

# 3D Documentation of a Basketmaker Petroglyph Panel in Southeastern Utah



Faithleigh M. Podzimek, Dr. Phil R. Geib

Department of Global Integrative Studies, University of Nebraska-Lincoln

## SITE & SETTING

- Inaccessible Rock Art Panel (petroglyphs = marks made by removing rock)
- Basketmaker Period (400 BC- 400 AD)
- Location: Moqui Canyon tributary, San Juan County, Utah (Bureau of Land Management property)
- Context: U-shaped Alcove known as archaeological site 42SA749
- Panel occurs 10-30 m above modern ground surface
- Height precludes traditional documentation methods or even ascertaining what images are present
- Drone used to generate a 3D model ("Preservation" by digital documentation)




Image 1: The Alcove, from above looking down, by the drone





Image 2: Alcove wall, captured by Dr. Phil R. Geib

#### METHODS

- 3D Model Technique: Structure from Motion (SfM)
- Approximates a three-dimensional structure using overlapping twodimensional images
- Photo capture using a drone with image resolution of 5472 x 3648 pixels
- 1,333 images taken of the cliff face with the petroglyphs



**Image 3:** Small white shapes show the position and orientation of a photograph captured by the drone




Image 4: Photogrammetry processing steps involving aligning the images and producing the pointcloud



**Image 5:** Low resolution 3D model

## RESULTS & ANALYSIS

- Archaic (~ 3000 400 BC)
  Stick-like figures
  Animals
- Basketmaker (~400 BC AD 400) motifs and elements
  - Anthropomorphs (human-like figures)
    - \* Twins
  - \* Flute Players
  - Concentric circles
  - Dotted Lines
  - Bighorn sheep




Image 6: Outlined animals, anthropomorphs, concentric circles, and twins



Image 7: Outlined animal and anthropomorphic figures





Image 8: Outlined Anthropomorph figure

## RAW DRONE IMAGES



Images 9-11: Edited with Photoshop to improve the visibility of petroglyphs



Archaic style
Glen Canyon Linear
bighorn sheep

## DISCUSSION

- Overcame inaccessibility
- Tested the ability of the drone and technique.
- Preserve fragile sites without further endangering their integrity.
- Drone method was:
  - Reliable
  - Easy to transport
  - Cost-efficient

## ACKNOWLEDGEMENTS

Dr. Phil R. Geib, Faculty Mentor
Ben Kreimer, UNL affiliate, Drone Technician
UNL McNair Scholars Program & Staff

